Index to buildings by zone

Red Zone

- R1 Law Building
- R2 Frankland Building
- R3 Hills Building
- R4 Aston Webb Lapworth Museum (Reopening 2016)
- R5 Aston Webb B Block
- R6 Aston Webb Great Hall
- R7 Aston Webb Student Hub (Opening September 2015)
- R8 Physics West
- R9 Nuffield
- R10 Physics East
- R11 Medical Physics
- R12 Bramall Music Building
- R13 Poynting Building
- R14 Barber Institute of Fine Arts
- R15 Watson Building
- R16 Arts Building
- R17 Ashley Building
- R18 Strathcona Building
- R19 Education Building
- R20 J G Smith Building
- R21 Muirhead Tower
- R22 Main Library
- R23 University Centre R24 Staff House
- R25 Munrow Sports Centre
- R26 Geography
- R27 Biosciences Building
- R28 Murray Learning Centre
- R29 Postgraduate Centre (under construction)
- R30 New Library (under construction)

Blue Zone

- B1 Medical School
- B2 Institute of Biomedical Research including IBR West
- B3 Wellcome Clinical Research Facility
- B4 Robert Aitken Institute for Clinical Research
- B5 CRUK Institute for Cancer Studies and Denis Howell Building
- B6 Research Park
- B7 90 Vincent Drive
- B8 Henry Wellcome Building for Biomolecular NMR Spectroscopy
- B9 Medical Practice and Dental Centre
- B10 Advanced Therapies Facility
- B11 BioHub Birmingham
- B12 Health Sciences Research Centre

Orange Zone

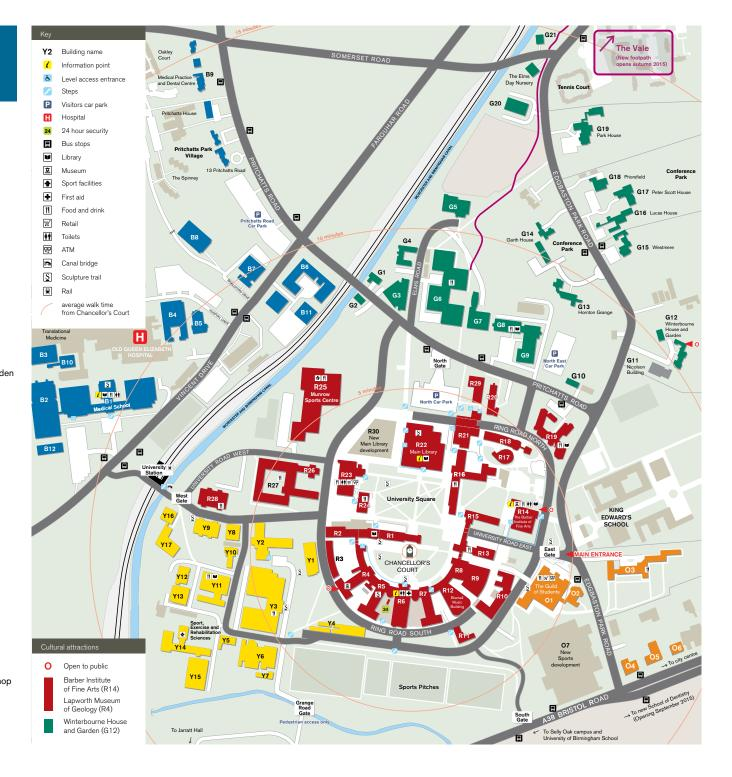
- O1 The Guild of Students
- O2 St Francis Hall
- O3 University House O4 Ash House
- O5 Beech House
- O6 Cedar House
- O7 New Sports Development (under construction)

Green Zone

- G1 32 Pritchatts Road
- G2 31 Pritchatts Road
- G3 European Research Institute
- G4 3 Elms Road
- G5 Computer Centre
- G6 Metallurgy and Materials
- G7 IRC Net Shape Laboratory
- G8 Gisbert Kapp Building
- G9 52 Pritchatts Road
- G10 54 Pritchatts Road
- G11 Nicolson Building G12 Winterbourne House and Garden
- G15 Westmere
- G18 Priorsfield
- G19 Park House
- G20 Flms Plant
- G22 Elms Day Nursery
- Green Zone Conference Park
- G13 Hornton Grange
- G14 Garth House
- G16 Lucas House
- G17 Peter Scott House

Yellow Zone

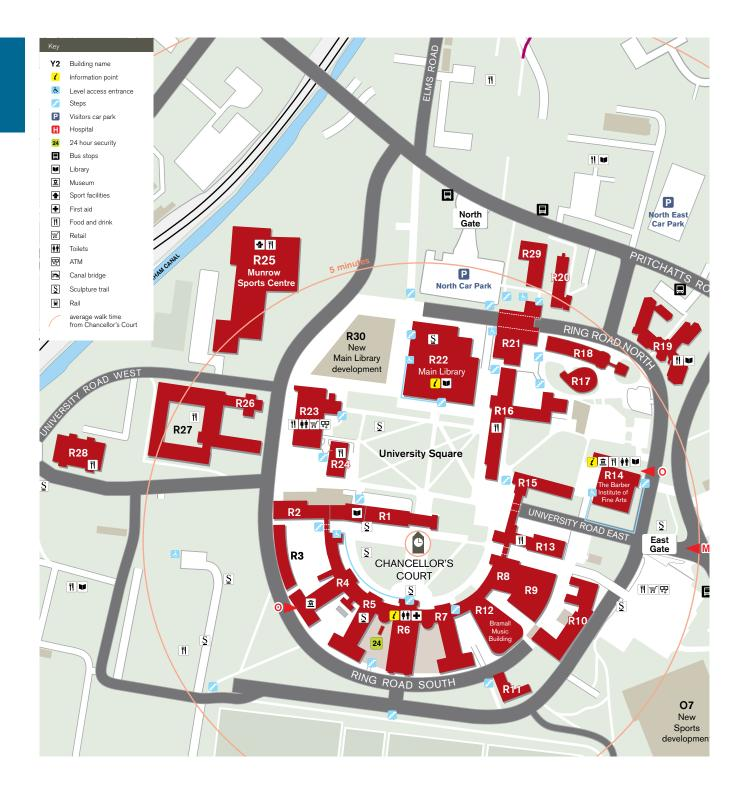
- Y1 Old Gymnasium
- Y2 Haworth Building
- Y3 Mechanical and Civil
- Engineering Building
- Terrace Huts
- Estates West
- Y6 Maintenance Building
- Y7 Grounds and Gardens
- Y8 Chemistry West
- Y9 Computer Science
- Y10 Alta Bioscience
- Y11 Chemical Engineering
- Y12 Biochemical Engineering
- Y13 Chemical Engineering Workshop
- Y14 Sport, Exercise and Rehabilitation Sciences
- Y15 Civil Engineering Laboratories
- Y16 Occupational Health
- Y17 Public Health



Index to buildings by zone

Red Zone

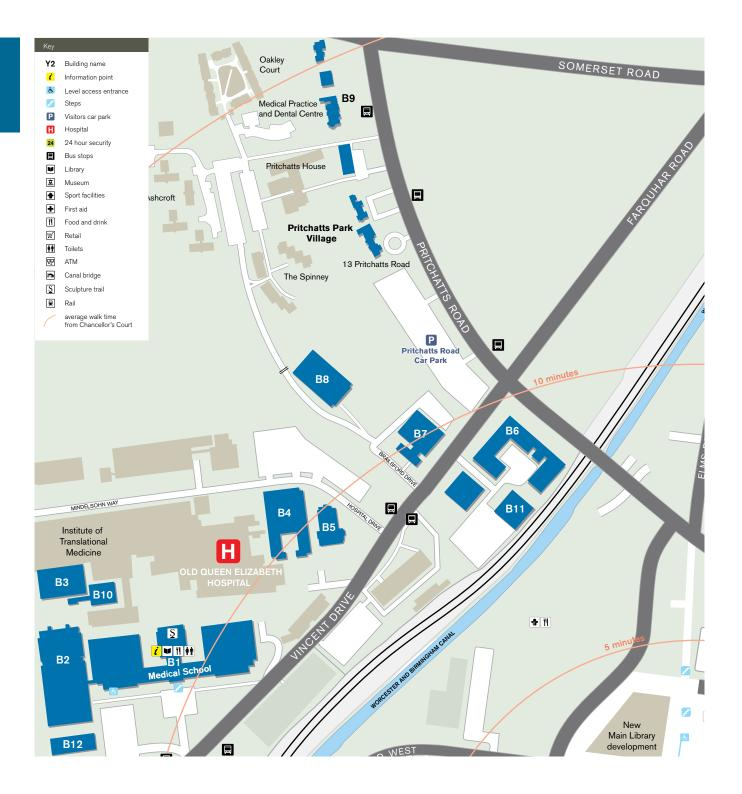
- R1 Law Building
- R2 Frankland Building
- R3 Hills Building
- R4 Aston Webb Lapworth Museum (Reopening 2016)
- R5 Aston Webb B Block
- R6 Aston Webb Great Hall
- R7 Aston Webb Student Hub(Opening September 2015)
- R8 Physics West
- R9 Nuffield
- R10 Physics East
- R11 Medical Physics
- R12 Bramall Music Building
- R13 Poynting Building
- R14 Barber Institute of Fine Arts
- R15 Watson Building
- R16 Arts Building
- R17 Ashley Building
- R18 Strathcona Building
- R19 Education Building
- R20 J G Smith Building
- R21 Muirhead Tower
- R22 Main Library
- R23 University Centre
- R24 Staff House
- R25 Munrow Sports Centre
- R26 Geography
- R27 Biosciences Building
- R28 Murray Learning Centre
- R29 Postgraduate Centre (under construction)
- R30 New Library (under construction)



Index to buildings by zone

Blue Zone

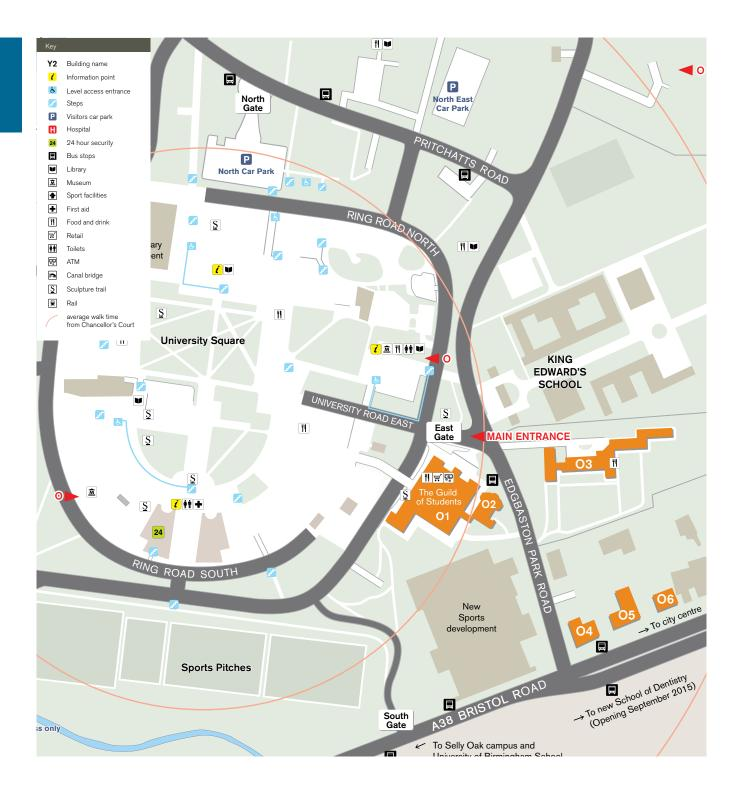
- B1 Medical School
- B2 Institute of Biomedical Research including IBR West
- B3 Wellcome Clinical Research Facility
- B4 Robert Aitken Institute for Clinical Research
- B5 CRUK Institute for Cancer Studies and Denis Howell Building
- B6 Research Park
- B7 90 Vincent Drive
- B8 Henry Wellcome Building for Biomolecular NMR Spectroscopy
- B9 Medical Practice and Dental Centre
- B10 Advanced Therapies Facility
- B11 BioHub Birmingham
- B12 Health Sciences Research Centre (HSRC)



Index to buildings by zone

Orange Zone

- O1 The Guild of Students
- O2 St Francis Hall
- O3 University House
- O4 Ash House
- O5 Beech House
- O6 Cedar House
- O7 New Sports Development
 - (under construction)



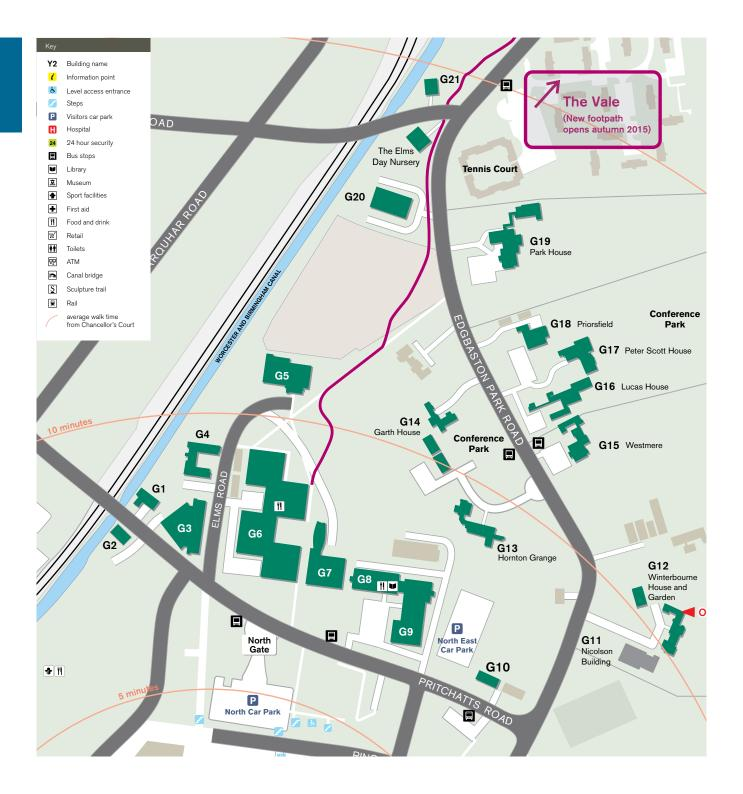
Index to buildings by zone

Green Zone

- G1 32 Pritchatts Road
- G2 31 Pritchatts Road
- G3 European Research Institute
- G4 3 Elms Road
- G5 Computer Centre
- G6 Metallurgy and Materials
- G7 IRC Net Shape Laboratory
- G8 Gisbert Kapp Building
- G9 52 Pritchatts Road
- G10 54 Pritchatts Road
- G11 Nicolson Building
- G12 Winterbourne House and Garden
- G15 Westmere
- G18 Priorsfield
- G19 Park House
- G20 Elms Plant
- G22 Elms Day Nursery

Green Zone Conference Park

- G13 Hornton Grange
- G14 Garth House
- G16 Lucas House
- G17 Peter Scott House



Index to buildings by zone

Yellow Zone

	\sim \sim	
Y1	Old Gym	macilim
	Old Gill	ıııasıuııı

- Y2 Haworth Building
- Y3 Mechanical and Civil Engineering Building
- Y4 Terrace Huts
- Y5 Estates West
- Y6 Maintenance Building
- Y7 Grounds and Gardens
- Y8 Chemistry West
- Y9 Computer Science
- Y10 Alta Bioscience
- Y11 Chemical Engineering
- Y12 Biochemical Engineering
- Y13 Chemical Engineering Workshop
- Y14 Sport, Exercise and
 - Rehabilitation Sciences
- Y15 Civil Engineering Laboratories
- Y16 Occupational Health
- Y17 Public Health

